

# EXHIBIT D

Board of Zoning Adjustment District of Columbia CASE NO.19704 EXHIBIT NO.7D


### VIEW LOOKING NORTH




#### **VIEW LOOKING WEST**



#### **VIEW LOOKING SOUTH**



## VIEW LOOKING EAST



# VIEW WEST FROM THE INTERSECTION OF 35<sup>th</sup> and B STREETS



VIEW EAST FROM THE INTERSECTION OF 34<sup>th</sup> and B STREETS

